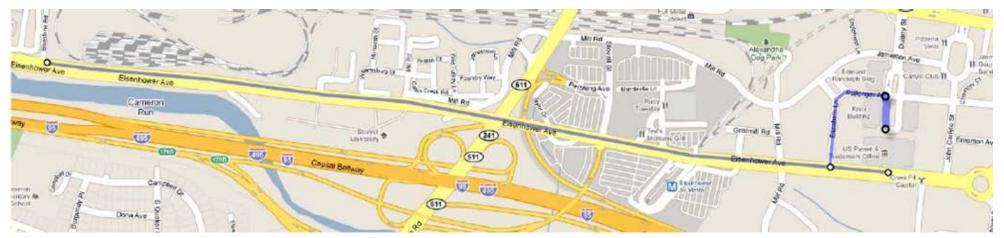
PTOS Innovation 5K - Race Map (5/20/2017)

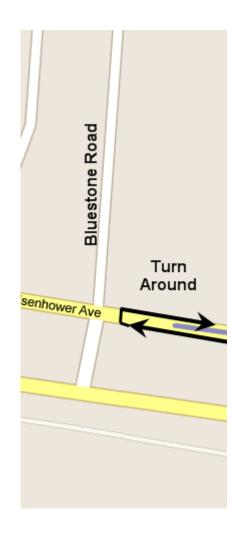


Course Description (enlarged images of start/finish and turn around on next page):

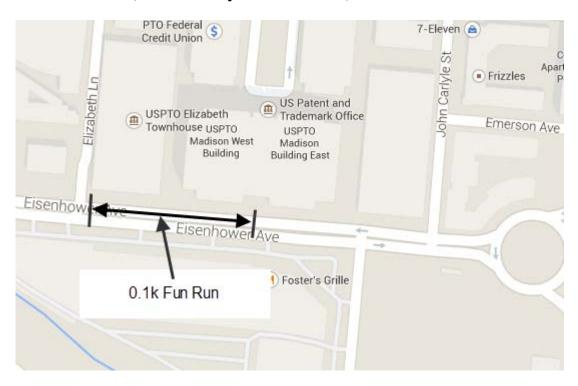
- 1. Race will begin at 8:15 pm.
- 2. Start Line will be located behind Madison Atrium on Eisenhower Ave.
- 3. Runners will run west approx. 1.5 miles on Eisenhower Ave. to just before Bluestone Rd.
- 4. Turn around located just before Bluestone Rd.
- 5. Runners will run east approx. 1.4 miles on Eisenhower Ave. (staying on westbound side of Eisenhower Ave.) until Elizabeth Lane
- 6. Runners turn left onto Elizabeth Lane and proceed to Ballenger Ave.
- 7. Runners turn right onto Ballenger Ave. and proceed to Dulany St.
- 8. Runners turn right onto Dulany St. and proceed to finish line
- 9. Finish line located on Dulany St. in front of the Madison Building Course Length 5k (3.1miles)

Start/Finish Line





0.1k Fun Run (Immediately before the 5k)



Fun Run Description

- Start time of 8:00pm, located between Elizabeth Lane and the 5k start line on Eisenhower Ave.